Attachment "Z"

From: Aidan O'Brien apobr@yahoo.com @

Subject: 1826 Crisler / Culvert to Marmont / Mudflow / Huge Safety Concern

Date: August 25, 2021 at 5:20 PM


To: Travis Longcore tlongcore@mac.ocm, Travis Longcore longcore@urbanwildlands.org

AO


August 25, 2021

Just at 1826 Crisler is a low point that directs into a water drainage culvert that connects directly to the top of Marmont Anenue 250 feet below.

Photo from today at end of Culvert / Top of Marmont with GrandView / Crisler directly above








In 2016 at the old water tower site at 8420 GrandView(less than a block away) there was a huge mud flow from the site all the way down to Hillside Avenue that continued on all the way to Sunset Blvd.

See photos below for the extent and depth of the inundation.

No one has been able to fix the Hillside and it now remains permanently hazardous.

A similar flow to Marmont would be devastating.

It will only take a good rainstorm while under construction for this to happen.



Aidan O'Brien MD 8382 GrandView Drive Los Angeles

CA 90046-1918

